

## **U.S. Coast Guard SARSAT Report**











LCDR Kathy Niles SARSAT Liaison Officer U.S. Coast Guard Office of Search and Rescue







## >U.S. Coast Guard Office of SAR

## SAR Incidents and Statistics

## SARSAT Projects





## USCG Office of SAR (CG-534)

#### U.S. Coast Guard Headquarters Office of Search and Rescue


CAPT David McBride: Chief, Office of Search and Rescue (CG-534)

#### SAR Policy Division (CG-5341):

Search Planning Applications Development –SAROPS
 SAR Data Analysis - Resource & Policy Changes
 SAR Data – MISLE
 CG Addendum to National SAR Supplement
 Self-Locating Datum Marker Buoy Program

#### SAR Coordination Division (CG-5342):

National SAR Committee (NSARC)
 SARSAT Program
 SAR Agreements
 AMVER Program
 ICAO/IMO Joint Working Group on SAR
 Mass Rescue Operations





# USCG Office of SAR (CG-534)

#### **USCG Office of Search and Rescue Coordination Division**

- Mr. Rick Button: Chief, SAR Coordination Division (CG-5342)
- LCDR Kathy Niles: SARSAT Liaison Officer (until 25 June 2010)
- LCDR Mark Turner: SARSAT Liaison Officer (mid July)
- Mr. Dave Edwards: International Engagement (ICAO/IMO JWG on SAR)
- Mr. Harold Hunt: Mass Rescue Operatior
- Mr. Ben Strong: Amver Marketing



# United States National SAR Committee (NSARC)

#### **Member Agencies**

- Department of Defense
- Department of Interior
- Department of Commerce
- Department of Transportation
- Federal Communications Commission
- National Aeronautics and Space Administration
- Department of Homeland Security (2007)

### **Coast Guard Chairs the Committee!**







## **Two Primary NSARC Documents**

#### National Search and Rescue Plan of the United States

National SAR Supplement (NSS) to the IAMSAR Manual

#### **SARSAT Issues**



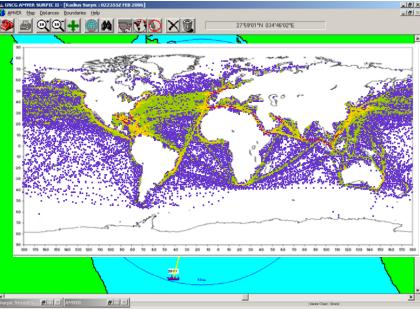
NSARC Commercial Emergency Notification and Locating Device Working Group



## Automated Mutual assistance VEssel Reporting (AMVER) System

- AMVER is a computer-based vessel reporting system that exists to promote safety of life and property at sea. AMVER information is used to assist SAR Coordinators to locate assistance for maritime emergencies anywhere in the world.
- •Over 3617 vessels voluntarily report their position to the USCG daily ready to lend assistance in an emergency.
- •237 persons were rescued by AMVER vessels in 2009.









#### **Amver maintains:**

• an internet site <u>www.amver.com</u>

• an internet web log or "blog" www.amveruscg.blogspot.com

- a Facebook page
- a Twitter account
- a Flickr page
- a YouTube channel



AMVER Maritime Relations U.S. Coast Guard Battery Park Building 1 South Street New York, NY 10004

Telephone: (011-1) 212.668.7764 Telex: 127594 AMVERNYK Fax:(011-1) 212.668.7684

# U.S. Coast Guard SAR Statistics









# An "Average Day" in the U.S. Coast Guard:

#### On an average day, the Coast Guard:

Conducts 109 SAR Cases
Saves 10 lives
Assists 192 people in distress
Protects \$2,791,841 in property









# **USCG SAR Statistics:**

	2009	2008	2007	2006
Cases	23,556	24,228	26,940	28,154
Sorties	24,688	25,540	26,667	28,658
Lives Saved	4,873	4,875	5,202	5,276
Lives Assisted	34,448	31,594	35,813	38,126
Property Saved	\$917M	\$147.8M	\$113.1M	\$110.7M















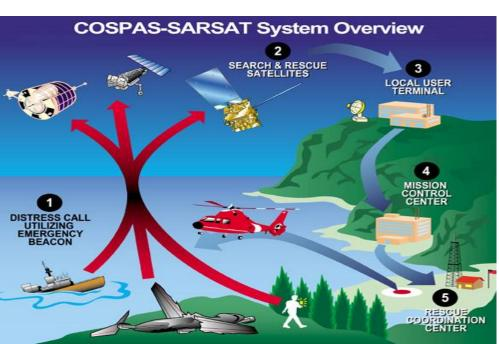
#### **SARSAT Rescues in the U.S.**

2009

Total: 195 Rescues at sea: 154 people Aviation rescues: 8 people PLB rescues: 33 people



2009



Total: 145 Rescues at sea: 126 people PLB rescues: 19 people



# **SARSAT Rescues**





British-flagged S/V California



Danish vessel Nord Nightingale



Crew of the Nord Nightingale with Clive Cockram

- •March 2010
- •Clipper Round the World Race
- 800 miles northeast of Midway Island
- ■50 mph winds / 20 ft seas



# **USCG SARSAT Work**













- Cospas-Sarsat meetings: Council, Joint Committee, Expert WG
- ➢ RTCM participation: SC-110 & SC-128
- ➢NSARC Commercial Emergency Notification Device WG
- ≻2010 SARSAT Conference for RCC personnel
- ≻406 MHz Direction Finding capabilities (aircraft, portable)
- ➢Outreach and education activities
- Next generation SARSAT = Distress Alerting Satellite System (DASS)



# USCG 406 MHz DF Capabilities

≻The USCG is in the process of equipping their search aircraft with 406 MHz homing capability.





# USCG 406 MHz DF Capabilities

As of April 2010, 138 of the 190 USCG aircraft (approx. 73% of the fleet) are outfitted with the DF-430 system.

HU-25: 15 operational
HC-130H: 19 operational
HC-130J: 6 operational
HC-144A: 8 operational
MH-65C/D: 62 operational, plus 10 in mod. at ALC
MH-60T: 12 operational, plus 6 in mod. at ALC

HH-65C: 28 operational, DF-430 installs 0% MH-60J: 24 operational, DF-430 installs 0%

\*these aircraft will be upgraded during scheduled product line platform upgrades









Becker Portable 406 MHz Direction Finder





- > 2011 SARSAT Conference for RCC personnel
- > 406 MHz Direction Finding capabilities (portable, ashore, afloat)
- ➢ EPIRB AIS
- Registration improvement
- Outreach activities
- DASS Integration
- …and much, much more!



# **U.S. Coast Guard Report**



# **Any Questions??? LCDR Kathy Niles U.S. Coast Guard Headquarters** Office of Search and Rescue (CG-534) katherine.m.niles@uscg.mil (202) 372-2089 Visit Our Website! www.uscg.mil/hq/cg5/cg534

Visit Our Blog! www.uscgsar-onscene.blogspot.com